

MORAY EAST	Issue Date	18/09/2019
WEEKLY NOTICE OF OPERATIONS	Ref: 8460001-PC0010-MWE-REP-0027	Rev: 02

Work Planned for the Period 16.09.2019 to 22.09.2019

Construction work for Moray East Offshore Wind Farm commenced on the 18th May 2019.

The key aim of the Weekly Notice of Operations is to give a global view of activities and vessels involved. Questions regarding the operations will be welcome preferably well in advance of each construction activity.

Moray East is developing the Moray East Offshore Wind Farm in the Outer Moray Firth on the south eastern area of the Smith Bank located to the north of the Aberdeenshire and Moray coast. The development will consist of 100 offshore wind turbines (WTGs) (with a total capacity of approximately 950 MW) and three Offshore Substation Platforms (OSPs). Water depths in the Moray East site range from approximately 38 m below LAT to 54 m below LAT. The generated power will be transmitted to the grid via three subsea export cable circuits to the landfall location at Inverboyndie bay on the Aberdeenshire coast. The onshore export cables continue underground to the Moray East substation currently under construction near New Deer. The Moray East offshore development boundary is shown in black on Figure 1 below. Details of location of work activities within this area will be provided as work progresses.

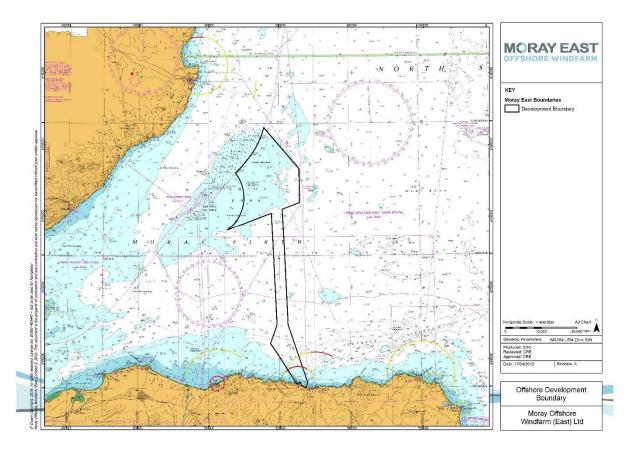


Figure 1 - Moray East Offshore Development Boundary



MORAY EAST	Issue Date	18/09/2019
WEEKLY NOTICE OF OPERATIONS	Ref: 8460001-PC0010-MWE-REP-0027	Rev: 02

It is currently anticipated that weather permitting offshore construction works will be carried out year-round and on a continuous basis (i.e. 24 hour working, seven days a week) unless notified otherwise.

Moray East's Marine Coordination Centre in Fraserburgh is manned 24 hours, 7 days per week.

The construction works, which have commenced from the 18th May 2019, are as follows:

- Piling operations / soil plug removal works (detailed in this notice);
- Guard vessel duties (detailed in this notice).
- Horizontal Directional Drilling (HDD) works (detailed in this notice).

1 Contact Details for Marine Coordination

The following contact can provide more information if required. Please note that specific queries can also be addressed to the relevant vessel or shore based representative.

Telephone Number (Day Operations)	+44 (0) 778 706 5714
Emergency Contact (24/7)	+44 (0) 1346 511 838
Marine Coordinator Email	MarineCoordination.MORAYEAST@Morayeast.com
Address	Dalrymple Hall, Dalrymple St, Fraserburgh, AB43 9BD

2 Completed Operations

2.1 Moray East Construction Markers

Moray East has completed the deployment of nine construction marker buoys around the Moray East site. The marker buoys will remain in place until after construction of the Moray East Offshore Wind Farm is complete. The co-ordinates for the as-built marker buoys are provided in the Table 1 below.

Table 1 – Marker buoy locations

Name	WGS84		WGS84 UTM Zone 30N	
Name	Latitude (dms)	Longitude (dms)	Easting (m)	Northing (m)
Buoy 1 - North Cardinal Buoy,				
Pillar shaped with a north				
cardinal shaped top mark,	58° 18' 6.600" N	2° 41' 4.800" W	518481.96	6462358.27
exhibiting a Quick (Q) White				
(W) light character and AIS.				
Buoy 2 - Special Mark Buoy,				
Pillar shaped with a yellow 'x'	58° 16' 48.300" N	2° 37' 55.380" W	521579.08	6459952.33
shaped top mark, exhibiting a Fl	36 10 46.300 N	2 37 33.360 W	321379.00	0435532.33
Y 5s light character.				
Buoy 3 - Special Mark Buoy,				
Pillar shaped with a yellow 'x'	58° 15' 8.460" N	2° 35' 57.300" W	523521.05	6456875.58
shaped top mark, exhibiting a Fl	30 13 0.400 N	2 33 37.300 W	323321.03	0430673.36
Y 5s light character.				



MORAY EASTIssue Date18/09/2019WEEKLY NOTICE OF OPERATIONSRef: 8460001-PC0010-MWE-REP-0027Rev: 02

Name	WGS84		WGS84 UTM Zone 30N	
Name	Latitude (dms)	Longitude (dms)	Easting (m)	Northing (m)
Buoy 4 - East Cardinal Buoy, Pillar shaped with an east cardinal shaped top mark, exhibiting a Very (V) Q (3) 5 second (s) W light character and AIS.	58° 10' 44.10" N	2° 32' 45.85" W	526697.39	6448719.65
Buoy 5 - Special Mark Buoy, Pillar shaped with a yellow 'x' shaped top mark, exhibiting a FI Y 5s light character.	58° 7' 49.680" N	2° 35' 20.640" W	524201.44	6443309.27
Buoy 6 - Special Mark Buoy, Pillar shaped with a yellow 'x' shaped top mark, exhibiting a FI Y 5s light character.	58° 6' 43.980" N	2° 38' 19.860" W	521280.40	6441260.65
Buoy 7 - Special Mark Buoy, Pillar shaped with a yellow 'x' shaped top mark, exhibiting a FI Y 5s light character.	58° 4' 57.240" N	2° 47' 9.360" W	512624.16	6437922.64
Buoy 8 – South Cardinal, Pillar shaped with a south cardinal shaped top mark, exhibiting a V Q (6) + L FI 10s W light character and AIS.	58° 4' 1.140" N	2° 52' 6.660" W	507757.35	6436175.21
Buoy 9 - Special Mark Buoy, Pillar shaped with a yellow 'x' shaped top mark, exhibiting a FI Y 5s light character.	58° 8' 37.080" N	2° 50' 37.080" W	509205.67	6444712.15



MORAY EAST	Issue Date	18/09/2019
WEEKLY NOTICE OF OPERATIONS	Ref: 8460001-PC0010-MWE-REP-0027	Rev: 02

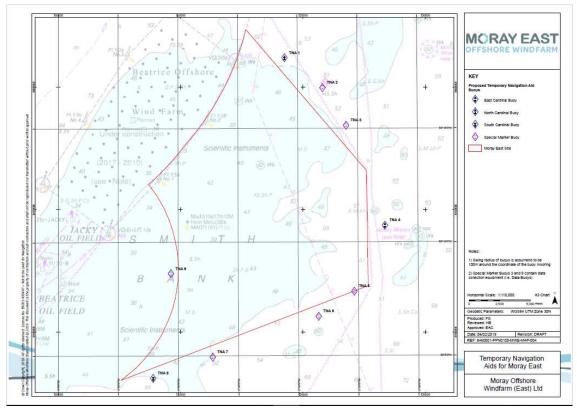


Figure 2 - Layout of demarcation buoyage

3 <u>Piling Operations/Soil Plug Removal Works</u>

GeoSea NV Geotechnical & Offshore Solutions have been contracted by Moray East to carry out pile foundation installation at the Moray East site. The vessels associated with the planned works are detailed in Section 3.1 below.

The piling operations commenced on the 19th May 2019 and are scheduled to take place over a period of approximately 11 months. Information on the WTG and OSP foundation locations in the Moray East site and the piling operations anticipated in the next four weeks are provided in Sections 3.2 and 3.4 below.



MORAY EAST	Issue Date	18/09/2019
WEEKLY NOTICE OF OPERATIONS	Ref: 8460001-PC0010-MWE-REP-0027	Rev: 02

3.1 Vessels associated with the planned works

3.1.1 Pin Pile Support Vessel

MV Normand Service		
General Description and Dimensions:	DP 2 PSV vessel	
	LOA: 88.0 m, Beam: 18.0 m, Draught: 4.5 m	
Call Sign:	LAFR8	
MMSI:	257062690	
On Board Contact:	Mob: +32 486 36 42 31	
Offshore Manager / Party Chief:	Tobe Possimiers/Hans Miedema	
E-mail:	possemiers.tobe@deme-group.com	
Onshore Representative:	Edward Maycock	





MORAY EAST	Issue Date	18/09/2019
WEEKLY NOTICE OF OPERATIONS	Ref: 8460001-PC0010-MWE-REP-0027	Rev: 02

3.1.2 Pin Pile Installation / Soil Plug Removal Vessel

MV Apollo		
General Description and Dimensions:	Offshore Heavy Lift DP2 jack up vessel	
	LOA: 89 m, Beam: 45 m, Draught: 15 m	
Call Sign:	LXBP	
MMSI:	253586000	
On Board Contact:	Mob: +32 486 36 42 31	
Offshore Manager / Party Chief:	Tobe Possimiers/Hans Miedema	
E-mail:	possemiers.tobe@deme-group.com	
Onshore Representative:	Edward Maycock	





MORAY EAST	Issue Date	18/09/2019
WEEKLY NOTICE OF OPERATIONS	Ref: 8460001-PC0010-MWE-REP-0027	Rev: 02

3.2 Foundation Locations

Foundation locations for piling operations are shown in Table 2 below. Locations where piling has been completed are highlighted in Figure 3 – Turbine location map. No piling will take place on site until further notified, with operations shifting to plug soil removal as detailed in Sections 3.4 and 3.5 below.

Table 2 - WTG locations and Installation Status

Turbine ID	Latitude (DD MM.mmm)	Longitude (DD MM.mmm)	Piling Complete
ME-A01	58° 4.550' N	2° 52.147' W	19/08/2019
ME-A02	58° 5.158' N	2° 52.144' W	
ME-B02	58° 5.147' N	2° 50.570' W	
ME-B03	58° 5.755' N	2° 50.567' W	
ME-B04	58° 6.364' N	2° 50.564' W	01/09/2019
ME-B05-OFF	58° 6.967' N	2° 50.544' W	
ME-B13	58° 11.838' N	2° 50.540' W	
ME-B14	58° 12.446′ N	2° 50.538' W	09/07/2019
ME-C05	58° 6.961' N	2° 48.986' W	30/08/2019
ME-C07	58° 8.177' N	2° 48.980' W	
ME-C08	58° 8.785' N	2° 48.977' W	
ME-C09	58° 9.394' N	2° 48.973' W	
ME-C10	58° 10.002' N	2° 48.970' W	
ME-C11	58° 10.610' N	2° 48.967' W	
ME-C12	58° 11.218' N	2° 48.964' W	
ME-C13	58° 11.826' N	2° 48.961' W	
ME-C14	58° 12.435' N	2° 48.958' W	08/07/2019
ME-C15	58° 13.043' N	2° 48.955' W	10/07/2019
ME-C16	58° 13.651' N	2° 48.951' W	12/07/2019
ME-D04	58° 6.341' N	2° 47.414' W	
ME-D05	58° 6.949' N	2° 47.410' W	
ME-D07	58° 8.166′ N	2° 47.403' W	
ME-D08	58° 8.774' N	2° 47.399' W	
ME-D09	58° 9.382' N	2° 47.396' W	
ME-D10	58° 9.990' N	2° 47.392' W	
ME-D11	58° 10.598' N	2° 47.389' W	
ME-D12	58° 11.207' N	2° 47.385' W	
ME-D13	58° 11.815' N	2° 47.381' W	
ME-D14	58° 12.423' N	2° 47.378' W	
ME-D15	58° 13.031' N	2° 47.374' W	
ME-D16	58° 13.639' N	2° 47.371' W	11/07/2019
ME-D17	58° 14.248' N	2° 47.367' W	13/07/2019
ME-E04	58° 6.329' N	2° 45.838' W	
ME-E05	58° 6.937' N	2° 45.834' W	



 MORAY EAST
 Issue Date
 18/09/2019

 WEEKLY NOTICE OF OPERATIONS
 Ref: 8460001-PC0010-MWE-REP-0027
 Rev: 02

Turbine ID	Latitude (DD MM.mmm)	Longitude (DD MM.mmm)	Piling Complete
ME-E19	58° 15.452' N	2° 45.778' W	14/07/2019
ME-F04	58° 6.317' N	2° 44.263' W	
ME-F21	58° 16.656' N	2° 44.187' W	16/07/2019
ME-G05	58° 6.913' N	2° 42.683' W	
ME-G06	58° 7.521' N	2° 42.678' W	
ME-G07	58° 8.129' N	2° 42.673' W	24/08/2019
ME-G09	58° 9.345' N	2° 42.663' W	07/08/2019
ME-G10	58° 9.954' N	2° 42.658' W	18/08/2019
ME-G11	58° 10.562' N	2° 42.653' W	
ME-G13	58° 11.778' N	2° 42.643' W	05/07/2019
ME-G15	58° 12.995' N	2° 42.633' W	27/06/2019
ME-G16	58° 13.603' N	2° 42.629' W	24/06/2019
ME-G17	58° 14.211' N	2° 42.624' W	17/06/2019
ME-G18	58° 14.819' N	2° 42.619' W	16/06/2019
ME-G19	58° 15.428' N	2° 42.614' W	09/06/2019
ME-G20	58° 16.036' N	2° 42.609' W	
ME-G21	58° 16.644' N	2° 42.604' W	22/07/2019
ME-G22	58° 17.252' N	2° 42.599' W	17/07/2019
ME-H05	58° 6.900' N	2° 41.107' W	
ME-H06	58° 7.508' N	2° 41.102' W	
ME-H07	58° 8.116' N	2° 41.096' W	
ME-H08	58° 8.724' N	2° 41.091' W	
ME-H09	58° 9.333' N	2° 41.086' W	05/08/2019
ME-H10	58° 9.941' N	2° 41.080' W	
ME-H13	58° 11.765' N	2° 41.064' W	04/07/2019
ME-H14	58° 12.374' N	2° 41.059' W	28/06/2019
ME-H16	58° 13.590' N	2° 41.048' W	23/06/2019
ME-H17	58° 14.198' N	2° 41.042' W	19/06/2019
ME-H18	58° 14.806' N	2° 41.037' W	08/08/2019
ME-H19	58° 15.415' N	2° 41.032' W	08/06/2019
ME-H20	58° 16.023' N	2° 41.026' W	24/07/2019
ME-H21	58° 16.631' N	2° 41.021' W	21/07/2019
ME-H22	58° 17.239' N	2° 41.015' W	18/07/2019
ME-106	58° 7.495' N	2° 39.526' W	
ME-107	58° 8.103' N	2° 39.520' W	
ME-I19	58° 15.401' N	2° 39.450' W	05/06/2019
ME-I20	58° 16.010' N	2° 39.444' W	07/06/2019
ME-J07	58° 8.090' N	2° 37.943' W	23/08/2019
ME-J08	58° 8.698' N	2° 37.937' W	22/08/2019
ME-J09	58° 9.306' N	2° 37.930' W	
ME-J10	58° 9.914' N	2° 37.924' W	04/08/2019



 MORAY EAST
 Issue Date
 18/09/2019

 WEEKLY NOTICE OF OPERATIONS
 Ref: 8460001-PC0010-MWE-REP-0027
 Rev: 02

Turbine ID	Latitude (DD MM.mmm)	Longitude (DD MM.mmm)	Piling Complete
ME-J12	58° 11.131' N	2° 37.912' W	
ME-J13	58° 11.739' N	2° 37.905' W	02/07/2019
ME-J14	58° 12.347' N	2° 37.899' W	30/06/2019
ME-J16	58° 13.563' N	2° 37.886' W	21/06/2019
ME-J17	58° 14.172' N	2° 37.880' W	02/06/2019
ME-J18	58° 14.780' N	2° 37.874' W	20/06/2019
ME-J19-OFF	58° 15.383' N	2° 37.887' W	
ME-K09	58° 9.292' N	2° 36.353' W	
ME-K10	58° 9.900' N	2° 36.346' W	29/07/2019
ME-K11	58° 10.509' N	2° 36.339' W	29/07/2019
ME-K16	58° 13.550' N	2° 36.306' W	31/05/2019
ME-K17-OFF	58° 14.189' N	2° 36.133' W	30/05/2019
ME-L09	58° 9.278' N	2° 34.775' W	27/09/2019
ME-L11	58° 10.494' N	2° 34.761' W	27/09/2019
ME-L12	58° 11.103' N	2° 34.754' W	25/07/2019
ME-L13	58° 11.711' N	2° 34.747' W	
ME-E18	58° 14.844' N	2° 45.782' W	14/07/2019
ME-E14	58° 12.411' N	2° 45.798' W	07/07/2019
ME-I18	58° 14.793' N	2° 39.455' W	17/08/2019
ME-F08	58° 8.750' N	2° 44.245' W	29/08/2019
ME-G08	58° 8.737' N	2° 42.668' W	
ME-H11	58° 10.549' N	2° 41.075' W	
ME-C04	58° 6.353' N	2° 48.989' W	
ME-C02	58° 5.136' N	2° 48.995' W	
ME-D06	58° 7.557' N	2° 47.407' W	
ME-OSP1	58° 7.546' N	2° 45.830' W	21/08/2019
ME-OSP2	58° 13.007' N	2° 44.214' W	19/08/2019
ME-OSP3	58° 9.928' N	2° 39.502' W	20/08/2019



MORAY EAST WEEKLY NOTICE OF OPERATIONS	Issue Date	18/09/2019
	Ref: 8460001-PC0010-MWE-REP-0027	Rev: 02

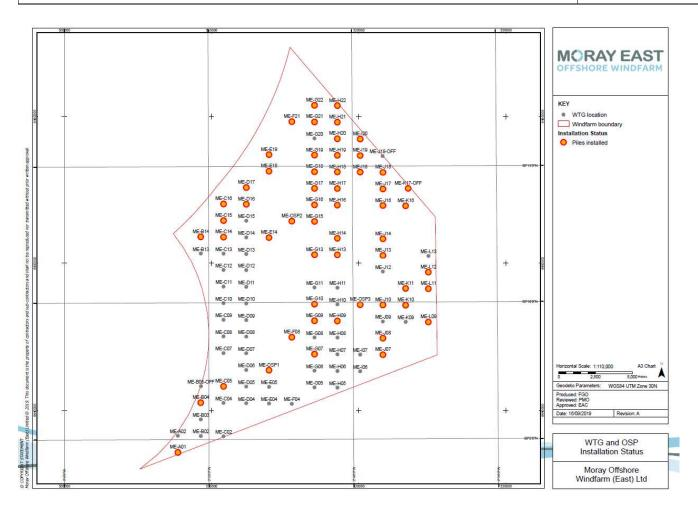


Figure 3 – Turbine location and Installation Status



MORAY EAST	Issue Date	18/09/2019
WEEKLY NOTICE OF OPERATIONS	Ref: 8460001-PC0010-MWE-REP-0027	Rev: 02

3.3 Piling Operations

Pile foundations will be installed by the Heavy Lift Vessel (HLV) Apollo which will arrive at the proposed foundation installation location and will be positioned in readiness for the foundation installation works. This will involve the vessel entering DP2 and then jacking up to operational draft.

Pile foundations will be installed by the use of a Pile Installation Template (see Figure 4 below), where 3 pin piles will be stabbed into the seabed through the piling temple then driven to target depth in readiness for the Jacket installation.

The Piling Template will then be recovered to the Apollo, then she will relocate to the next location for installation.

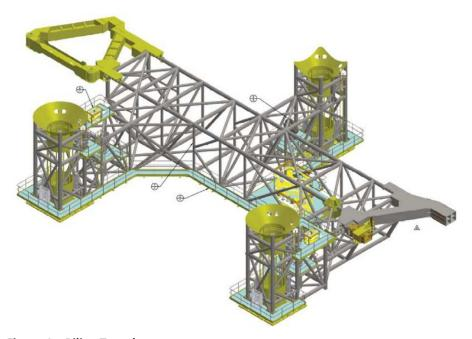


Figure 4 – Piling Template

3.4 Soil Plug Removal works

The HLV Apollo will re-visit the previously piled locations to carry out soil plug removal. The Apollo will position, jack-up (within the same footprint as during piling operations) and remove the build-up of soil inside the piles in readiness for jacket installation. The Apollo will use a mechanical grab and air lift tool to remove the soil build up to the required depth for grout adhesion during the jacket installation campaign.

3.5 Soil Plug Removal works for the month ahead

The planned soil plug removal works (as detailed above in Section 3.4) are expected to take place for the next four weeks from the date of this notice in the area highlighted in yellow in Figure 5 below. Construction works could take place out of this area due to unforeseen circumstances.



MORAY EAST	Issue Date	18/09/2019
WEEKLY NOTICE OF OPERATIONS	Ref: 8460001-PC0010-MWE-REP-0027	Rev: 02

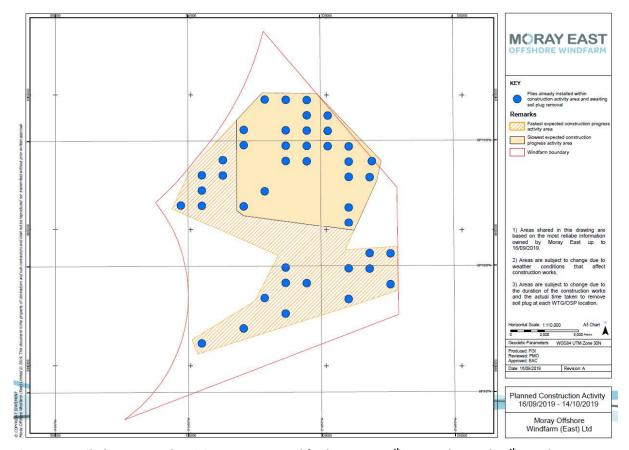


Figure 5 – Soil Plug Removal activity area expected for between 16th September and 14th October 2019

The latitude and longitude for the Soil Plug Removal activity in the above highlighted area is referenced in the Table 3 below.



MORAY EAST	Issue Date	18/09/2019
WEEKLY NOTICE OF OPERATIONS	Ref: 8460001-PC0010-MWE-REP-0027	Rev: 02

Table 3 – Coordinates for Soil Plug Removal activity area expected for between 16th September and 14th October 2019

Id	Progress	Latitude (DMS)	Longitude (DMS)	Latitude (DM)	Longitude (DM)
1	Fastest Progress	58° 13' 53.961"" N	2° 49' 49.597"" W	58° 13.899' N	2° 49.827' W
2	Fastest Progress	58° 12' 18.855"" N	2° 51' 12.904"" W	58° 12.314' N	2° 51.215' W
3	Fastest Progress	58° 10' 26.196"" N	2° 43' 14.605"" W	58° 10.437' N	2° 43.243' W
4	Fastest Progress	58° 8' 38.524"" N	2° 45' 0.029"" W	58° 8.642' N	2° 45.000' W
5	Fastest Progress	58° 7' 5.573"" N	2° 49' 43.460"" W	58° 7.093' N	2° 49.724' W
6	Fastest Progress	58° 6' 32.115"" N	2° 49' 17.967"" W	58° 6.535' N	2° 49.299' W
7	Fastest Progress	58° 9' 2.628"" N	2° 34' 11.939"" W	58° 9.044' N	2° 34.199' W
8	Fastest Progress	58° 10' 47.419"" N	2° 34' 13.617"" W	58° 10.790' N	2° 34.227' W
9	Fastest Progress	58° 10' 39.509"" N	2° 38' 9.803"" W	58° 10.658' N	2° 38.163' W
10	Fastest Progress	58° 13' 24.938"" N	2° 35' 46.261"" W	58° 13.416' N	2° 35.771' W
11	Fastest Progress	58° 14' 12.448"" N	2° 35' 25.658"" W	58° 14.207' N	2° 35.428' W
12	Fastest Progress	58° 16' 53.448"" N	2° 40' 15.384"" W	58° 16.891' N	2° 40.256' W
13	Fastest Progress	58° 16' 56.286"" N	2° 44' 23.102"" W	58° 16.938' N	2° 44.385' W
14	Fastest Progress	58° 15' 51.025"" N	2° 46' 20.122"" W	58° 15.850' N	2° 46.335' W

Id	Progress	Latitude (DMS)	Longitude (DMS)	Latitude (DM)	Longitude (DM)
1	Slowest Progress	58° 15' 51.025"" N	2° 46' 20.122"" W	58° 15.850' N	2° 46.335' W
2	Slowest Progress	58° 12' 14.937"" N	2° 46' 20.703"" W	58° 12.249' N	2° 46.345' W
3	Slowest Progress	58° 12' 2.267"" N	2° 45' 48.454"" W	58° 12.038' N	2° 45.808' W
4	Slowest Progress	58° 11' 25.681"" N	2° 37' 29.782"" W	58° 11.428' N	2° 37.496' W
5	Slowest Progress	58° 13' 24.938"" N	2° 35' 46.261"" W	58° 13.416' N	2° 35.771' W
6	Slowest Progress	58° 14' 12.448"" N	2° 35' 25.658"" W	58° 14.207' N	2° 35.428' W
7	Slowest Progress	58° 16' 53.448"" N	2° 40' 15.384"" W	58° 16.891' N	2° 40.256' W
8	Slowest Progress	58° 16' 56.286"" N	2° 44' 23.102"" W	58° 16.938' N	2° 44.385' W

The above figure and coordinates for the area where soil plug removal works are expected in the month ahead will be updated on a weekly basis through the Weekly Notice of Operations together with and update on the planned piling operations.



MORAY EAST	Issue Date	18/09/2019
WEEKLY NOTICE OF OPERATIONS	Ref: 8460001-PC0010-MWE-REP-0027	Rev: 02

4 **Guard Vessels**

Kinnaird Marine Limited has been appointed by Moray East to provide guard vessels during the piling campaign. Apart from times of extreme weather, there will always be at least one guard vessel on station during piling operations. The guard vessel's primary duty is security of the construction site by informing and warning non-construction vessels of the ongoing activities and associated Safety Zones.

Mariners are requested to navigate with caution and keep continued watch on VHF Ch. 16, 87 and 73 when navigating the area.

4.1 Guard Vessel – GV Replenish

GV Replenish		
General Description and Dimensions:	Guard Vessel	
	LOA: 24.36 m, Beam: 7.17 m, Draught 3.48 m	
Call Sign:	MASY7	
MMSI:	235055180	
On Board Contact:	Master	
Offshore Manager / Party Chief:	N/A	
E-mail:	gvreplenish@gmail.com	
Onshore Representative:	Enrique Alvarez	





MORAY EAST	Issue Date	18/09/2019
WEEKLY NOTICE OF OPERATIONS	Ref: 8460001-PC0010-MWE-REP-0027	Rev: 02

4.2 Guard Vessel – KMS Ability N294

KMS Ability N294	
General Description and Dimensions:	Guard Vessel
	LOA: 23.14 m, Beam: 6.63 m, Draught: 3.20 m
Call Sign:	MDFW3
MMSI:	235014666
On Board Contact:	Master
Offshore Manager / Party Chief:	N/A
E-mail:	gvability@gmail.com
Onshore Representative:	Enrique Alvarez





MORAY EAST	Issue Date	18/09/2019
WEEKLY NOTICE OF OPERATIONS	Ref: 8460001-PC0010-MWE-REP-0027	Rev: 02

5 <u>Horizontal Directional Drilling (HDD)</u>

Please be advised that Moray Offshore Windfarm (East) Limited (Moray East) have commenced HDD construction works. There will be a total of 3 phases during 2019 with the second and third phase planned for September and October.

Anchors will be deployed in readiness for the 1st phase of HDPE duct pipe installation utilising the vessel Voe Jarl and will remain in place until phase 3 is complete. There will be three main ACTIVITIES as part of each phase of these works at the HDD location: HDPE duct pipe tow to HDD location, cable duct pull in and post pull in burial works on the sea bed. Each complete phase should take circa 22 days to complete. The vessel details for each phase are provided below, as well as the overall programme for Phase 1.

5.1 Anchor installations Inverboyndie Bay

Figure 6 below shows the anchor locations at the HDD location near Inverboyndie Bay and Table 4 provides the coordinates of the relevant anchor positions.

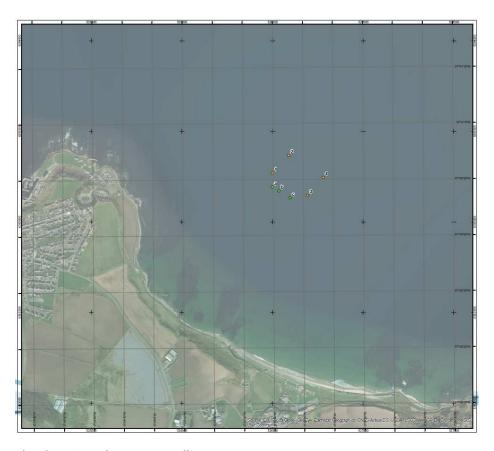


Figure 6 - Anchor locations shown on satellite map.



MORAY EAST	Issue Date	18/09/2019
WEEKLY NOTICE OF OPERATIONS	Ref: 8460001-PC0010-MWE-REP-0027	Rev: 02

Table 4 - Anchor positions Lat/Long

ID	Longitude	Latitude
1	57° 40.852 N	2° 33.338 W
2	57° 40.904 N	2° 33.247 W
3	57° 40.785 N	2° 33.143 W
4	57° 40.839 N	2° 33.056 W
a	57° 40.811 N	2° 33.339 W
b	57° 40.799 N	2° 33.302 W
С	57° 40.778 N	2° 33.241 W

5.2 Main working vessel anchor installation and duct pull in – Multicat and DSV — Voe Jarl

Voe Jarl:		
General Description and Dimensions:	Multicat Anchoring and Dive Vessel	
Call Sign:	MSBB3	
MMSI:	210779000	
On Board Contact:	Master 07502297888	
Offshore Manager / Party Chief:	Vessel Master	
E-mail:	voejarl@delta-marine.scot	
Onshore Project Representative:	Gareth Ellis Gareth.ellis@morayeast.com	





MORAY EAST	Issue Date	18/09/2019
WEEKLY NOTICE OF OPERATIONS	Ref: 8460001-PC0010-MWE-REP-0027	Rev: 02

5.3 ACTIVITY 1 - Transit route for HDPE pipe tow Cromarty Firth to Inverboyndie Bay

The HDPE pipes will be towed individually to the HDD area at Inverboyndie Bay following the transit route shown in Figure 7 below. The route coordinates are provided in Table 5. The vessels engaged in the towing of the pipes are identified below.

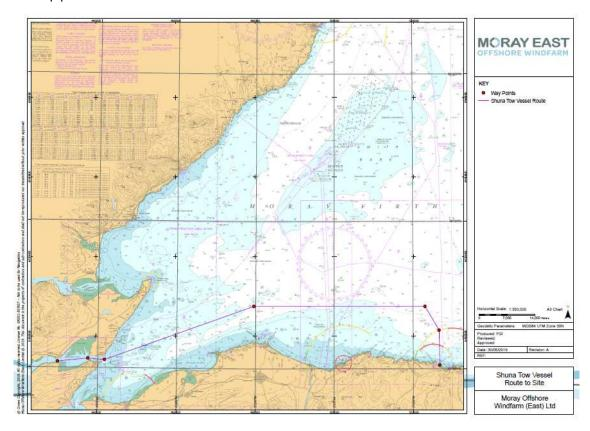


Figure 7 - Transit route/waypoints for the planned tow

Table 5 - Transit route waypoints

Way Point	Lat	Lon	Dist to Next	Total	Remarks
1	57° 40.810' N	004° 10.160' W	4.24NM	00.00 NM	Wet stow location
2	57° 41.280' N	004° 02.480' W	2.26 NM	04.24 NM	
3	57° 41.110' N	003° 58.270' W	20.77 NM	06.50 NM	
4	57° 48.500' N	003° 20.450' W	21.64 NM	27.27 NM	
5	57° 48.500' N	002° 36.950' W	23.93NM	48.91 NM	
6	57° 45.250' N	002° 33.410' W	04.77NM	72.83NM	
7	57° 40.530' N	002° 33.280' W		77.66NM	Boyndie Bay



MORAY EAST	Issue Date	18/09/2019
WEEKLY NOTICE OF OPERATIONS	Ref: 8460001-PC0010-MWE-REP-0027	Rev: 02

Shuna	
General Description and Dimensions:	Towing vessel
Call Sign:	VQBP3
MMSI:	235007528
On Board Contact:	lan Beaton 07713064672
Offshore Manager / Party Chief:	Vessel Master
E-mail:	admin@seafastltd.co.uk
Onshore Representative:	Gareth Ellis Gareth.ellis@morayeast.com





MORAY EAST	Issue Date	18/09/2019
WEEKLY NOTICE OF OPERATIONS	Ref: 8460001-PC0010-MWE-REP-0027	Rev: 02

Teal Of Wick	
General Description and Dimensions:	Tail end vessel
Call Sign:	ZQXM9
MMSI:	235000773
On Board Contact:	lan Beaton 07713064672
Offshore Manager / Party Chief:	Offshore Manager
E-mail:	admin@seafastltd.co.uk
Onshore Representative:	Gareth Ellis Gareth.ellis@morayeast.com





MORAY EAST	Issue Date	18/09/2019
WEEKLY NOTICE OF OPERATIONS	Ref: 8460001-PC0010-MWE-REP-0027	Rev: 02

Waterfall	
General Description and Dimensions:	Guard/Chase Vessel
Call Sign:	2CBT4
MMSI:	235071392
On Board Contact:	Master
Offshore Manager / Party Chief:	N/A
E-mail:	bill@moraymarine.com
Onshore Representative:	Gareth Ellis Gareth.ellis@morayeast.com





MORAY EAST	Issue Date	18/09/2019
WEEKLY NOTICE OF OPERATIONS	Ref: 8460001-PC0010-MWE-REP-0027	Rev: 02

Rhona	
General Description and Dimensions:	Crew Transfer/Support Vessel
Call Sign:	VQBP3
MMSI:	235007528
On Board Contact:	lan Beaton 07713064672
Offshore Manager / Party Chief:	Vessel Master
E-mail:	admin@seafastltd.co.uk
Onshore Representative:	Gareth Ellis Gareth.ellis@morayeast.com



5.4 ACTIVITY 2 – HDD duct pull in works [RESTRICTED AREA]

Once the HDPE pipes are on location they will be connected up to the HDD drill string via a pulling head and using divers from the Voe Jarl. Then pull back through the punchout hole will commence, drawing the ducts back to landfall as shown in Figure 8 below.



MORAY EAST	Issue Date	18/09/2019
WEEKLY NOTICE OF OPERATIONS	Ref: 8460001-PC0010-MWE-REP-0027	Rev: 02

A restricted area as described in Figure 8 and the coordinates in Table 6 will be required for the operation lasting 72 hours (weather and operations dependent).

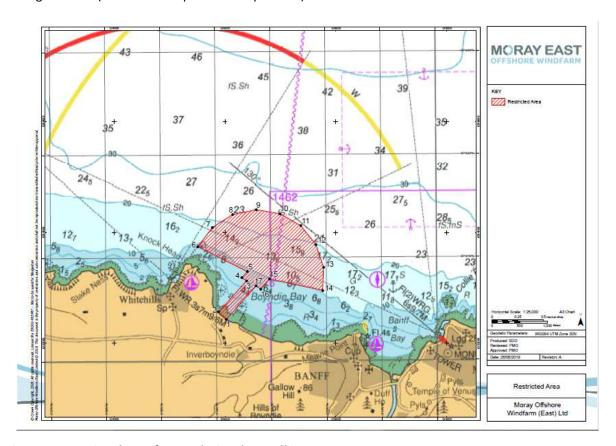


Figure 8 – Restricted area for use during duct pull in

Table 6 – Restricted area coordinates duct pull in only

Location	WGS84	
Location	Latitude	Longitude
1	57° 40.405'N	2° 33.820'W
2	57° 40.474'N	2° 33.960'W
3	57° 40.778'N	2° 33.448'W
4	57° 40.806'N	2° 33.536'W
5	57° 40.866'N	2° 33.434'W
6	57° 41.111'N	2° 34.328'W
7	57° 41.297'N	2° 34.063'W
8	57° 41.421'N	2° 33.693'W
9	57° 41.466'N	2° 33.265'W
10	57° 41.426'N	2° 32.835'W
11	57° 41.308'N	2° 32.459'W
12	57° 41.126'N	2° 32.186'W
13	57° 40.904'N	2° 32.052'W
14	57° 40.680'N	2° 32.070'W
15	57° 40.791'N	2° 33.032'W
16	57° 40.697'N	2° 33.190'W
17	57° 40.725'N	2° 33.279'W



MORAY EAST	Issue Date	18/09/2019
WEEKLY NOTICE OF OPERATIONS	Ref: 8460001-PC0010-MWE-REP-0027	Rev: 02

The duct to drill pipe connection will be made on the Voe Jarl. The Dive spread will be situated on the Voe Jarl which will be moored up on the anchor points mentioned above. These operations are planned between the hours of 07:00 - 19:00 or all daylight hours if required, with the Dive team mobilising daily from Macduff and Transferring via Support vessel Rhona, with the route plan defined below.

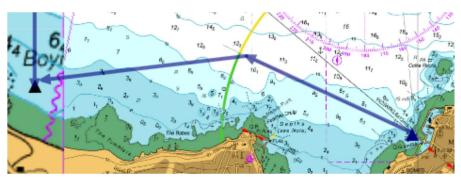


Figure 9 – Daily transit routes from Macduff base port to site

Table 7 – Daily transit route waypoints from Macduff base port to site

Way Point	Lat.	Long.	Dist.to next	Tot	Remarks
1	57° 40′.20′′ N	002° 30′.40″ W	0.84NM	00.00 NM	Entrance to Macduff
2	57° 40′.53″ N	002° 33′.20″ W	0.94 NM	1.78 NM	Site

5.5 ACTIVITY 3 - Post pull in dive works

A restricted area which is described by the anchor pattern of the DSV Voe Jarl in Table 6 above will be used for the duct pull operation which is expected to last 22 days weather permitting. The ducts will be lowered beneath the sea bed level by airlifting and secured in place with temporary concrete mattress (Figure 10). The Ducts will stay buried in the sea bed until the final cable installation and burial stage of the project in summer 2020.

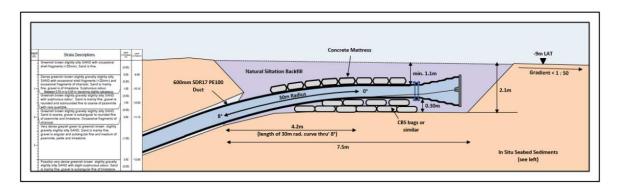


Figure 10 - As left detail of ducts in seabed



MORAY EAST	Issue Date	18/09/2019
WEEKLY NOTICE OF OPERATIONS	Ref: 8460001-PC0010-MWE-REP-0027	Rev: 02

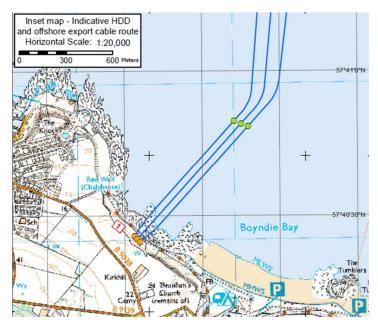


Figure 11 - Overview of export cable layout at landfall area, (green points show location of Figure 5 detail)

5.6 General Safety Advice for HDD operations

Whilst Diving operations are ongoing all vessels are requested to maintain their vessel and gears **outwith of the Restricted Area (described by RESTRICTED AREA in Figure 8 and Table 6 above)** from the Voe Jarl when the dive flag is shown. Mariners are requested to give all construction and support vessels a wide berth, to navigate with caution, to use all means appropriate to aid safe navigation as defined under COLREGS Rule 7, and keep continued watch on VHF Ch. 16 when navigating the area.

The Voe Jarl will display the Dive Flag whilst operations are ongoing (Figure 12).

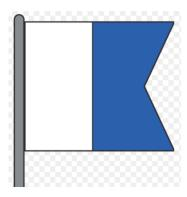


Figure 12 - Dive flag



MORAY EAST	Issue Date	18/09/2019
WEEKLY NOTICE OF OPERATIONS	Ref: 8460001-PC0010-MWE-REP-0027	Rev: 02

5.7 Programme

HDD Duct 2

Anchor Installation - Complete

Activity 1 Pipe Tow - Complete

Activity 2 - Pipe pull in [Restricted Area] — Complete

Activity 3 – Post pull dive works (burial) [Restricted Area] – 02-08-2019 – TBC

HDD Duct 1

Anchor Installation - Complete

Activity 1 Pipe Tow - 19-09-2019

Activity 2 - Pipe pull in [Restricted Area] - 20-09-2019

Activity 3 - Post pull dive works (burial) [Restricted Area] - 20-09-2019 - 11-10-2019

Please note that these are all subject to operational and weather restraints

6 Towage of the HDD Duct to Cromarty Firth

Please be advised that Moray Offshore Windfarm (East) Limited (Moray East)shall receive delivery of one HDPE pipe from Norway to a Wet Stowage area in the Cromarty Firth.

The HDPE Pipe will be towed from Stathelle (ETD 18-09-2019) to the Cromarty Firth, transit distance 482 nm and arriving circa 21st September 2019.

6.1 Transit route

The HDPE pipe will be towed to Cromarty following the transit route shown in Figure 13 below. The route coordinates are provided in Table 8 and the configuration of the tow is shown in Figure 14. The vessel engaged in the towing of the HDPE pipe is detailed below.



MORAY EAST	Issue Date	18/09/2019
WEEKLY NOTICE OF OPERATIONS	Ref: 8460001-PC0010-MWE-REP-0027	Rev: 02



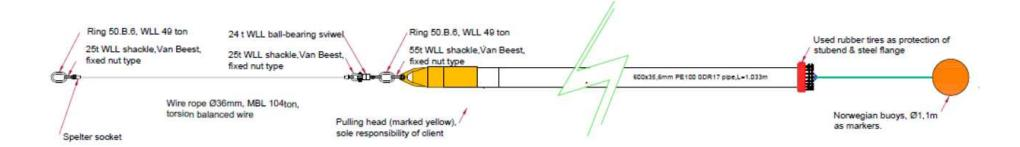
Figure 13 - Transit route/waypoints for the planned tow

Table 8 – Transit route waypoints

Waypoint	Latitude	Longitude
1	58° 26' 16.815" N	8° 57' 59.458" E
2	57° 55' 17.400" N	7° 39' 16.560" E
3	57° 55' 42.033" N	5° 19' 57.470" E
4	57° 53' 51.753" N	3° 13' 53.440" E
5	57° 50' 23.293" N	1° 12' 15.883" E
6	57° 46' 7.560" N	0° 59' 51.060" W
7	57° 45' 35.160" N	3° 27' 59.520" W
8	57° 40' 45.000" N	3° 56' 40.800" W



MORAY EAST WEEKLY NOTICE OF OPERATIONS	Issue Date	18/09/2019]
	Ref: 8460001-PC0010-MWE-REP-0027	Rev: 02	l



Self floating PE-pipe, Ø600mm in diameter with towing head.

Tail end sealed-off by stub-end, backing ring & mild steel blind lid, lay-out of towing operation for the Moray Firth replacement pipe project

Figure 14 - Configuration of tow



MORAY EAST	Issue Date	18/09/2019
WEEKLY NOTICE OF OPERATIONS	Ref: 8460001-PC0010-MWE-REP-0027	Rev: 02

Tug Egesund		
General Description and Dimensions:	Towing vessel	
Call Sign:	OWEQ2	
MMSI:	219012959	
On Board Contact:	Irridium: +8816 514 38888	
Offshore Manager / Party Chief:	Vessel Master	
E-mail:	egesund@svendborgbugser.dk	
Onshore Representative:	Gareth Ellis	



6.2 Hook off and Wet Stow Location

The HDPE pipe will be wet stored on the Back Isle side of the Cromarty Firth, opposite to Invergordon and close to the pier at Balbair as shown in Figure 15 below. The mooring coordinates are as follows:

Mooring 1 - (57° 40.714N) (004° 11.783W) Mooring 2 - (57° 40.717N) (004° 10.763W)

(NTM for Wet Stowage and surface marker buoys will be Issued by Port Authority)



MORAY EAST	Issue Date	18/09/2019
WEEKLY NOTICE OF OPERATIONS	Ref: 8460001-PC0010-MWE-REP-0027	Rev: 02



Figure 15 - Wet storage location

7 General Safety Advice

Please be aware that by virtue of their mode of operation and the equipment deployed the MV Apollo, Voe Jarl, Rhona, Shuna, Tug Egesund and the MV Normand Service will be Restricted in their Ability to Manoeuvre (RAM) as defined under COLREGS (International Regulations for Preventing Collisions at Sea 1972, Rule 3). Masters of vessels are therefore requested to maintain their vessels and gears at a minimum safe distance from these vessels of 500 metres when it is undertaking it work and showing the appropriate shapes and lights in accordance with COLREGS Rule 18.

In order to not compromise the safety of the MV Apollo and the MV Normand Service, the crew of each, and each vessel's ability to undertake its contracted works, fishermen who have static fishing gears deployed within the defined Moray East site (see Figure 2) are requested to provide the coordinates of such deployed gears in DMS and details of whether the surface markers used are visible at all states of visibility to Jen Miller using the below contact information (Section 58 of the Merchant Shipping Act 1995).

Fishermen who have static gears deployed beyond 12 nm are reminded that static gear must be marked in accordance with Commission Implementing Regulation (EU) No. 404/2011 (https://www.gov.uk/guidance/marking-of-fishing-gear-retrieval-and-notification-of-lost-gear#marking-of-fishing-gear).

The Scottish Ministers have authorised the use of the following safety zones as per Notice to Mariners to follow:

- 1. A 500 metre radius around each WTG and OSP where construction works are taking place that include sensitive activities being undertaken by vessels RAM. A maximum of three of such zones is permitted at any one time.
- 2. A 50 metre radius around partially completed WTGs and OSPs where work is not underway and the risk assessments identify a need.



MORAY EAST	Issue Date	18/09/2019
WEEKLY NOTICE OF OPERATIONS	Ref: 8460001-PC0010-MWE-REP-0027	Rev: 02

3. A 50 metre radius around each completed WTG and OSP prior to commissioning and as required by a risk assessment process.

All mariners are requested to give all construction and support vessels a wide berth.

Mariners are requested to navigate with caution, to use all means appropriate to aid safe navigation as defined under COLREGs Rule 7, and keep continued watch on VHF Ch. 16, 87 and 73 when navigating the area.

8 Meteorological Mast Unlit

Please be advised that Moray Offshore Windfarm (East) Limited (Moray East) Meteorological Mast is currently unlit.

During hours of darkness / low visibility the Guard Vessel Replenish will remain in the vicinity of the Mast and alert any transiting traffic within the CDM area of the Hazard. Vessel details are provided below.

Further details on the met mast are provided in Figures 16 and 17 and Table 9.

Updates on when the repair works will take place and the vessel(s) involved in the work will be provided through future NtMs and Weekly Notices of Operations.



Figure 16 – Photograph of the Meteorological Mast



MORAY EAST	Issue Date	18/09/2019
WEEKLY NOTICE OF OPERATIONS	Ref: 8460001-PC0010-MWE-REP-0027	Rev: 02

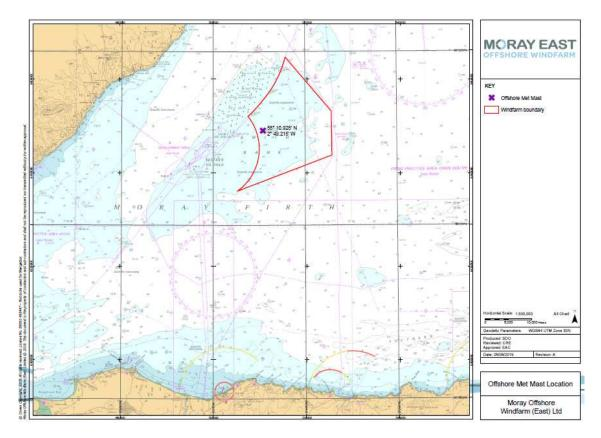


Figure 17 – Meteorological Mast location map

Table 9 - Met mast coordinates

Name	Latitude (DMS)	Longitude (DMS)	Latitude (DM)	Longitude (DM)
Met Mast	58° 10' 55.680" N	2° 49' 12.892" W	58° 10.928' N	2° 49.215' W

9 Fisheries Liaison

Fisheries liaison associated with the activity will be co-ordinated by Brown and May Marine. For any commercial fishery queries please contact:

Jen Hilton-Miller - Brown and May Marine Ltd.

Email: jen.miller@brownmay.com

Tel: +44 1379 872148 / + 44 7519 106002

Fisheries liaison support is also available through the Fisheries Liaison Officer onboard of the MV Apollo. Contacts provided below:

Name: William Spence

Email: williamspence14@yahoo.co.uk

Mobile: +44 7773 880786



MORAY EAST	Issue Date	18/09/2019
WEEKLY NOTICE OF OPERATIONS	Ref: 8460001-PC0010-MWE-REP-0027	Rev: 02

10 Distribution List

The distribution of this notice is as per email recipient's header. A central list of recipients is maintained by the Marine Coordinator; if you are not the appropriate recipient of these notices, or do not wish to receive the notices in the future, please contact us at the address included in Section 1 of this notice.

11 Website

The official website of Moray Offshore Windfarm (East) Limited can be found at:

http://www.morayoffshore.com/moray-east/the-project/

This website will contain all Notices to Mariners (NtMs) published by Moray East during the construction phase of the project, Weekly Notices of Operations and general information about the project.