## UNIVERSITY OF ABERDEEN

## NOTICE TO MARINERS

No. UoA/06/2020

## **MORAY FIRTH, SCOTLAND**

Date of notice: 30th June, 2020

Mariners are advised that the University of Aberdeen has <u>installed</u> moorings and equipment at the locations listed in table 1. Mariners should also note that the University of Aberdeen has <u>serviced and reinstalled in its existing location</u> the mooring and equipment listed in table 2.

Table 1. Mooring / equipment installation.

Table 1. Wooding / equipment histanation.					
Name	Coordinates (WGS84 datum)		Characteristics		
IMF-1	57° 40.860' N	003° 59.283' W	Subsurface. Ground line.		
IMF-2	57º 41.273' N	003° 58.928' W	Subsurface. Ground line.		
IMF-3	57º 40.630' N	003° 56.105' W	Subsurface. Ground line.		
IMF-4	57º 39.217' N	004° 01.090' W	Subsurface. Ground line.		
IMF-5	57º 38.648' N	003° 57.907' W	Subsurface. Ground line.		
IMF-6	57º 37.936' N	004° 02.275' W	Subsurface. Ground line.		
IMF-7	57° 36.699' N	004° 04.650' W	Subsurface. Ground line.		
IMF-8	57º 36.604' N	004° 01.280' W	Subsurface. Ground line.		
IMF-9	57º 36.310' N	003° 57.772' W	Subsurface. Ground line.		
IMF-10	57º 34.655' N	004° 04.458' W	Subsurface. Ground line.		
IMF-11	57º 34.654' N	004° 05.518' W	Subsurface. Ground line.		

Table 2. Mooring / equipment service & reinstallation.

Name	Coordinates (WGS84 datum)		Characteristics
02	57º 35.118' N	004° 05.875' W	Surface marked (round buoy). Ground line.

The above moorings support sound recording equipment, and / or acoustic loggers that record echolocation clicks of dolphins and porpoises (see images of devices later in this notice). Subsurface moorings extend no more than 3m vertically from the seabed.

The moorings listed in table 1 will be recovered in August. The mooring noted in table two is a long-term deployment and will remain in situ continuously.

A further Notice to Mariners will be issued in the event of additional operations on the above listed locations.

For information and enquiries please contact:


Tim Candido Barton,

Lighthouse Field Station, University of Aberdeen, George St., Cromarty, Ross-shire, IV11 8YL. +44 (0)1381 600548.

t.r.barton@abdn.ac.uk





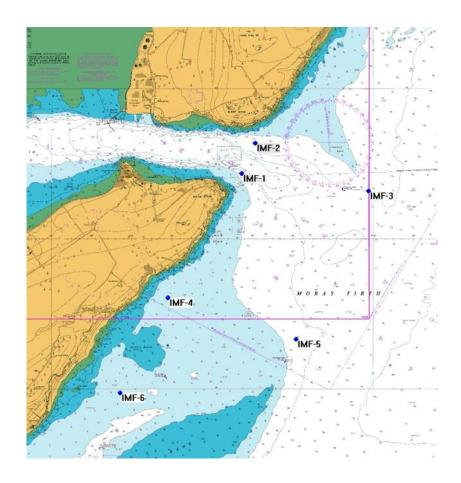


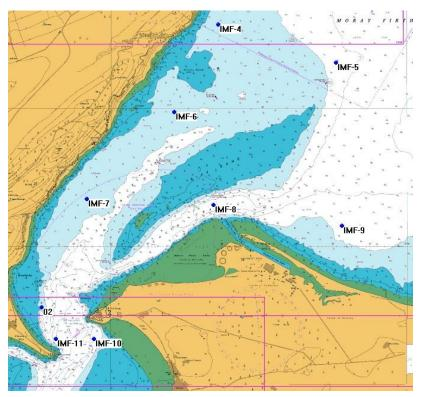
Lander (700 x 500mm)



Sound recorder (200 x 60mm)

Examples of equipment which the above moorings support.





Mooring locations noted in this Notice to Mariners.